



Inclusions/Exclusions Disclosure and Addendum

(Required for use with GCAAR Listing Agreement & Sales Contract)

PROPERTY ADDRESS: 15918 Chieftain Ave, Rockville, MD 20855-2134

PERSONAL PROPERTY AND FIXTURES: The Property includes the following personal property and fixtures, if existing: built-in heating and central air conditioning equipment, plumbing and lighting fixtures, sump pump, attic and exhaust fans, storm windows, storm doors, screens, installed wall-to-wall carpeting, central vacuum system (with all hoses and attachments); shutters; window shades, blinds, window treatment hardware, mounting brackets for electronics components, smoke, carbon monoxide, and heat detectors; TV antennas; exterior trees and shrubs; and awnings. Unless otherwise agreed to herein, all surface or wall mounted electronic components/devices **DO NOT CONVEY. The items checked below convey**. If more than one of an item conveys, the number of items is noted in the blank.

KITCHEN APPLIANCES	ELECTRONICS	RE	CREATION
X Stove/Range	X Security C	ameras	Hot Tub/Spa, Equipment, & Cover
Cooktop	X Security C Alarm Sys	stem	Pool Equipment & Cover
Wall Oven	Intercom		Sauna
X Microwave	Satellite D	Vishes	Playground Equipment
X Microwave X Refrigerator	Video Doo		
X w/ Ice Maker		OT	HER
Wine Refrigerator	LIVING AREAS		Storage Shed
X Dishwasher		Screen/Door X	Garage Door Opener
X Disposer		X _	2 Garage Door Remote/Fob
Separate Ice Maker	X Ceiling Fa		Back-up Generator
Separate Freezer	Window F		Radon Remediation System
Trash Compactor	X Window T	Treatments	Solar Panels (must include
			Solar Panel Seller
	WATER/HVAC		Disclosure/Resale Addendum)
X Washer Dryer		tener/Conditioner	
X Dryer		Air Filter	
	Furnace H		
	Window A	A/C Units	
	vater treatment systems, lawn DNVEY unless disclosed here:	contracts, pest control c	at conveys with the Property. 2/24/2021
Seller Terry Ad Gotzon	Date	Sellei ¹ Peng ² Gotzon	Date
Scher-Herry-A-Golzon	Date	Scher I eng Gotzon	Date
The Contract of Sale datedand	between Sell	ler Terry A Gotzon, Per	d only after presentation to the Buyer) ng Gotzon corporation of this Addendum.
Seller (sign only after Buver)	Date	Buyer	Date
Terry A Gotzon		· J -	
Seller (sign only after Buyer) Peng Gotzon	Date	Buyer	Date
This Recommended Form is the pro), Inc. and is for use by REALTOR® members only.

 GCAAR # 911 - Inclusions/Exclusions – MC & DC
 Page1 of 1

 RE/MAX, 3300 Olney-Sandy Spring Rd Olney MD 20832
 Phone: (301)785-9075

 Robert Kerxton
 Produced with Lone Wolf Transactions (zipForm Edition) 231 Shearson Cr. Cambridge, Ontario, Canada N1T 1J5





Homeowners Association (HOA) Seller Disclosure/Resale Addendum for Maryland

(Required for the Listing Agreement and required for either the GCAAR Contract or the Maryland REALTORS® Contract)

	Rockville		_, State	MD	Zip	20855-2	134 Lot:	2
ck/Squa	re:	Unit:		Sectio	on:		Tax ID #	160403721047
ting Spa	Rockville re:	orage Unit(s) #		Subdivision	/Project:	Res	idences at S	hady Grove
<u>PART</u>	I - SELLER DISCLOSU	<u>RE:</u>						
1.	SELLER'S ACKNOW	LEDGMENT: ALI	INFORM	ATION HE	REIN W	AS COMI	PLETED BY	THE SELLER
	The information contair Association Act is based							
2.	NAME OF HOMEOW Development and is subje							
3.	CURRENT FEES AND A. HOA Fee: Potentia storage unit, if appli	Buyers are hereby	advised that	at the present	HOA fe	e for the su	ubject unit ar	
	B. Special Assessment	S: X INO Y CS (II)	ves, comple	ter-4 below.)			
	 Reason for Assess Payment Schedul Number of payme Total Special Ass 	e: \$	per					
	3) Number of payme	ents remaining	P **	as of				(Dat
	4) Total Special As	sessment balance r	emaining: \$	\$				
	~ ~ ~							
	C. Delinquency: Are f	here anv delinquen	t Fees and/	or Special A	ssessmei	nts? 🛛 🗙 No) Ves	
	C. Delinquency: Are t				ssessmei	nts? X No	Yes	
	D. Fee Includes: The f	ollowing are include	d in the HO	DA Fee:	ssessmei			
		ollowing are include	d in the HO	DA Fee:	ssessmei			
4.	D. Fee Includes: The f	ollowing are include]Lawn Care [] Otl R FISCAL YEAR:	d in the HO her The total a	DA Fee:	ees, asses			
4.	D. Fee Includes: The f	ollowing are include Lawn Care Oth R FISCAL YEAR: g the prior fiscal yea	d in the HO her The total a r of the HO	DA Fee: amount of fe DA is as follow	ees, asses			
4.	 D. Fee Includes: The f None X Trash FEES DURING PRIO HOA upon the Lot durin Fees: Assessments: 	ollowing are include Lawn Care Oth R FISCAL YEAR: g the prior fiscal yea \$\$	d in the HO her The total a r of the HO 924.0	DA Fee: amount of fe DA is as follow <u>0</u>	ees, asses			
4.	 D. Fee Includes: The f None X Trash FEES DURING PRIOT HOA upon the Lot durin Fees: Assessments: Other Charges: 	ollowing are include Lawn Care Oth R FISCAL YEAR: g the prior fiscal yea \$\$	d in the HO her The total a r of the HO 924.0	DA Fee: amount of fe DA is as follow <u>0</u>	ees, asses			
4.	 D. Fee Includes: The f None X Trash FEES DURING PRIO HOA upon the Lot durin Fees: Assessments: 	ollowing are include Lawn Care Oth R FISCAL YEAR: g the prior fiscal yea	d in the HO her The total a r of the HO 924.0	DA Fee: amount of fe DA is as follow <u>0</u>	ees, asses			
	 D. Fee Includes: The f None X Trash FEES DURING PRIO HOA upon the Lot durin Fees: Assessments: Other Charges: Total: 	billowing are include Lawn Care Other R FISCAL YEAR: g the prior fiscal year \$ \$ \$ \$ \$ \$ \$ \$ \$ \$ \$ \$	ed in the HO ner The total a r of the HO 924.00 924.00	DA Fee: amount of fe DA is as follow <u>0</u> <u>-</u> <u>0</u>	ees, asses ws:	sments and	d other charg	ges imposed by
	 D. Fee Includes: The f None X Trash FEES DURING PRIOT HOA upon the Lot durin Fees: Assessments: Other Charges: Total: 	ollowing are include Lawn Care Oth R FISCAL YEAR: g the prior fiscal yea \$	ed in the HO her The total a r of the HO 924.00 924.00 ce(s) and St	DA Fee: amount of fe DA is as follow <u>0</u> <u>-</u> torage Unit(s	ees, asses ws:	sments and	d other charg	ges imposed by
	 D. Fee Includes: The f None X Trash FEES DURING PRIOT HOA upon the Lot durin Fees: Assessments: Other Charges: Total: PARKING AND STOP as: 1) General Common 	ollowing are include Lawn Care Oth R FISCAL YEAR: g the prior fiscal yea	d in the HO her The total : r of the HO 924.00 924.00 ce(s) and St l use (possil	DA Fee: amount of fe DA is as follow 0 - - torage Unit(s bly subject to	ees, asses ws:) may be	sments and designated or license a	d other charg l by the Asso greement), 2	ges imposed by pociation Docume) Limited Comm
	 D. Fee Includes: The f None X Trash FEES DURING PRIOT HOA upon the Lot durin Fees: Assessments: Other Charges: Total: 	ollowing are include Lawn Care Oth R FISCAL YEAR: g the prior fiscal yea S S CAGE: Parking Spa Elements for genera ne exclusive use of	d in the HO her The total : r of the HO 924.00 924.00 ce(s) and St l use (possil	DA Fee: amount of fe DA is as follow 0 - - torage Unit(s bly subject to	ees, asses ws:) may be	sments and designated or license a	d other charg l by the Asso greement), 2	ges imposed by pociation Docume) Limited Comr
	 D. Fee Includes: The f None X Trash FEES DURING PRIOTHOA upon the Lot durin Fees: Assessments: Other Charges: Total: PARKING AND STOF as: 1) General Common Elements assigned for the Storage Units convey with the storage Units convert with the storage	ollowing are include Lawn Care Oth R FISCAL YEAR: g the prior fiscal yea \$ \$ \$ CAGE: Parking Spa Elements for genera he exclusive use of th this property:	the in the HO her The total : r of the HO 924.00 924.00 ce(s) and St l use (possil a particular	DA Fee: amount of fe DA is as follow $\underline{0}$ - $\overline{0}$ torage Unit(s bly subject to r Unit, or 3)) may be conveye	designated or license a d by Deed	d other charg d by the Asso greement), 2 l. The follow	ges imposed by ociation Docume) Limited Comm ving Parking and
	 D. Fee Includes: The f None X Trash FEES DURING PRIO HOA upon the Lot durin Fees: Assessments: Other Charges: Total: PARKING AND STOF as: 1) General Common Elements assigned for the 	ollowing are include Lawn Care Oth R FISCAL YEAR: g the prior fiscal yea \$ \$ \$ CAGE: Parking Spa Elements for genera he exclusive use of th this property:	the in the HO her The total : r of the HO 924.00 924.00 ce(s) and St l use (possil a particular	DA Fee: amount of fe DA is as follow $\underline{0}$ - $\overline{0}$ torage Unit(s bly subject to r Unit, or 3)) may be conveye	designated or license a d by Deed	d other charg d by the Asso greement), 2 l. The follow	ges imposed by ociation Docume) Limited Comm ving Parking and
	 D. Fee Includes: The f None X Trash FEES DURING PRIOTHOA upon the Lot durin Fees: Assessments: Other Charges: Total: PARKING AND STOPE as: 1) General Common Elements assigned for the Storage Units convey with Parking Space #(s) Lot Block 	ollowing are include Lawn Care Other R FISCAL YEAR: g the prior fiscal year \$ <tr< td=""><td>the in the HO her The total a r of the HO 924.00 924.00 924.00 ce(s) and St l use (possil a particular</td><td>DA Fee: amount of fe DA is as follow <u>0</u> <u>-</u> torage Unit(s bly subject to r Unit, or 3) <u>, Lot</u></td><td>) may be b a lease of Conveye is is is Blo</td><td>designated or license a d by Deed s not separ- ck</td><td>d other charg d other charg greement), 2 l. The follow ately taxed. I and Tax I</td><td>ges imposed by peciation Docume () Limited Comm ving Parking and f separately taxe D #</td></tr<>	the in the HO her The total a r of the HO 924.00 924.00 924.00 ce(s) and St l use (possil a particular	DA Fee: amount of fe DA is as follow <u>0</u> <u>-</u> torage Unit(s bly subject to r Unit, or 3) <u>, Lot</u>) may be b a lease of Conveye is is is Blo	designated or license a d by Deed s not separ- ck	d other charg d other charg greement), 2 l. The follow ately taxed. I and Tax I	ges imposed by peciation Docume () Limited Comm ving Parking and f separately taxe D #
	 D. Fee Includes: The f None X Trash FEES DURING PRIOTHOA upon the Lot durin Fees: Assessments: Other Charges: Total: PARKING AND STOPE as: 1) General Common Elements assigned for the Storage Units convey with Parking Space #(s) Lot Block 	ollowing are include Lawn Care Other R FISCAL YEAR: g the prior fiscal year \$ <tr< td=""><td>the in the HO her The total a r of the HO 924.00 924.00 924.00 ce(s) and St l use (possil a particular</td><td>DA Fee: amount of fe DA is as follow <u>0</u> <u>-</u> torage Unit(s bly subject to r Unit, or 3) <u>, Lot</u></td><td>) may be b a lease of Conveye is is is Blo</td><td>designated or license a d by Deed s not separ- ck</td><td>d other charg d other charg greement), 2 l. The follow ately taxed. I and Tax I</td><td>ges imposed by peciation Docume () Limited Comm ving Parking and f separately taxe D #</td></tr<>	the in the HO her The total a r of the HO 924.00 924.00 924.00 ce(s) and St l use (possil a particular	DA Fee: amount of fe DA is as follow <u>0</u> <u>-</u> torage Unit(s bly subject to r Unit, or 3) <u>, Lot</u>) may be b a lease of Conveye is is is Blo	designated or license a d by Deed s not separ- ck	d other charg d other charg greement), 2 l. The follow ately taxed. I and Tax I	ges imposed by peciation Docume () Limited Comm ving Parking and f separately taxe D #
	 D. Fee Includes: The f None X Trash FEES DURING PRIOTHOA upon the Lot durin Fees: Assessments: Other Charges: Total: PARKING AND STOF as: 1) General Common Elements assigned for the Storage Units convey with the storage Units convert with the storage	ollowing are include Lawn Care Other R FISCAL YEAR: g the prior fiscal year \$ <tr< td=""><td>the in the HO her The total a r of the HO 924.00 924.00 924.00 ce(s) and St l use (possil a particular</td><td>DA Fee: amount of fe DA is as follow <u>0</u> <u>-</u> torage Unit(s bly subject to r Unit, or 3) <u>, Lot</u></td><td>) may be b a lease of Conveye is is is Blo</td><td>designated or license a d by Deed s not separ- ck</td><td>d other charg d other charg greement), 2 l. The follow ately taxed. I and Tax I</td><td>ges imposed by peciation Docume () Limited Comm ving Parking and f separately taxe D #</td></tr<>	the in the HO her The total a r of the HO 924.00 924.00 924.00 ce(s) and St l use (possil a particular	DA Fee: amount of fe DA is as follow <u>0</u> <u>-</u> torage Unit(s bly subject to r Unit, or 3) <u>, Lot</u>) may be b a lease of Conveye is is is Blo	designated or license a d by Deed s not separ- ck	d other charg d other charg greement), 2 l. The follow ately taxed. I and Tax I	ges imposed by peciation Docume () Limited Comm ving Parking and f separately taxe D #
	 D. Fee Includes: The f None X Trash FEES DURING PRIOTHOA upon the Lot durin Fees: Assessments: Other Charges: Total: PARKING AND STOPE as: 1) General Common Elements assigned for the Storage Units convey with Parking Space #(s) Lot Block 	ollowing are include Lawn Care Other R FISCAL YEAR: g the prior fiscal year \$ <tr< td=""><td>the in the HO her The total a r of the HO 924.00 924.00 924.00 ce(s) and St l use (possil a particular</td><td>DA Fee: amount of fe DA is as follow <u>0</u> <u>-</u> torage Unit(s bly subject to r Unit, or 3) <u>, Lot</u></td><td>) may be b a lease of Conveye is is is Blo</td><td>designated or license a d by Deed s not separ- ck</td><td>d other charg d other charg greement), 2 l. The follow ately taxed. I and Tax I</td><td>ges imposed by Deciation Docume () Limited Comr ving Parking and f separately taxe D #</td></tr<>	the in the HO her The total a r of the HO 924.00 924.00 924.00 ce(s) and St l use (possil a particular	DA Fee: amount of fe DA is as follow <u>0</u> <u>-</u> torage Unit(s bly subject to r Unit, or 3) <u>, Lot</u>) may be b a lease of Conveye is is is Blo	designated or license a d by Deed s not separ- ck	d other charg d other charg greement), 2 l. The follow ately taxed. I and Tax I	ges imposed by Deciation Docume () Limited Comr ving Parking and f separately taxe D #
	 D. Fee Includes: The f None X Trash FEES DURING PRIOTHOA upon the Lot durin Fees: Assessments: Other Charges: Total: PARKING AND STOPE as: 1) General Common Elements assigned for the Storage Units convey with Parking Space #(s) Lot Block 	ollowing are include Lawn Care Other R FISCAL YEAR: g the prior fiscal year \$ <tr< td=""><td>the in the HO her The total a r of the HO 924.00 924.00 924.00 ce(s) and St l use (possil a particular</td><td>DA Fee: amount of fe DA is as follow <u>0</u> <u>-</u> torage Unit(s bly subject to r Unit, or 3) <u>, Lot</u></td><td>) may be b a lease of Conveye is is is Blo</td><td>designated or license a d by Deed s not separ- ck</td><td>d other charg d other charg greement), 2 l. The follow ately taxed. I and Tax I</td><td>ges imposed by Deciation Docume () Limited Comp ving Parking and f separately taxe D #</td></tr<>	the in the HO her The total a r of the HO 924.00 924.00 924.00 ce(s) and St l use (possil a particular	DA Fee: amount of fe DA is as follow <u>0</u> <u>-</u> torage Unit(s bly subject to r Unit, or 3) <u>, Lot</u>) may be b a lease of Conveye is is is Blo	designated or license a d by Deed s not separ- ck	d other charg d other charg greement), 2 l. The follow ately taxed. I and Tax I	ges imposed by Deciation Docume () Limited Comp ving Parking and f separately taxe D #

GCAAR Form #904 - MD HOA Addendum

15918 Chieftain

MANAGEMENT AGENT OR AUTHORIZED PERSON: The management agent or person authorized by the HOA to provide information to the public regarding the HOA and the Development is as follows
 Name: FirstService Residential
 Phone: (703)385-1133

Address: 11351 Random Hill Rd Suite 500, Fairfax VA 22030

[OR] No agent or officer is presently authorized by the HOA to provide to the public information regarding the HOA and the Development. If none, please initial here /

- 7. SELLER'S KNOWLEDGE OF UNSATISFIED JUDGMENTS OR LAWSUITS: The Seller has no actual knowledge of any unsatisfied judgments, or pending lawsuits against the Homeowners Association, except as noted:
- 8. SELLER'S KNOWLEDGE OF PENDING CLAIMS, COVENANT VIOLATIONS OR DEFAULT: The Seller has no actual knowledge of any pending claims, covenant violations, actions or notices of default against the Lot, except as noted:
- **9.** NOTICE TO SELLER REGARDING OBLIGATIONS TO NOTIFY THE HOA: WITHIN THIRTY (30) CALENDAR DAYS OF ANY RESALE TRANSFER OF A LOT WITHIN A DEVELOPMENT, THE TRANSFEROR [SELLER] SHALL NOTIFY THE HOMEOWNERS ASSOCIATION FOR THE PRIMARY DEVELOPMENT OF THE TRANSFER. THE NOTIFICATION SHALL INCLUDE, TO THE EXTENT REASONABLY AVAILABLE, THE NAME AND ADDRESS OF THE TRANSFEROR [SELLER], THE DATE OF TRANSFER, THE NAME AND ADDRESS OF ANY MORTGAGEE, AND THE PROPORTIONATE AMOUNT OF ANY OUTSTANDING HOMEOWNERS ASSOCIATION FEE OR ASSESSMENT ASSUMED BY EACH OF THE PARTIES TO THE TRANSACTION.

10. NOTICE OF BUYER'S RIGHT TO RECEIVE DOCUMENTS PURSUANT TO THE MARYLAND HOMEOWNERS ASSOCIATION ACT (HOA DOCUMENTS):

THIS SALE IS SUBJECT TO THE REQUIREMENTS OF THE MARYLAND HOMEOWNERS ASSOCIATION ACT (THE "ACT"). THE ACT REQUIRES THAT THE SELLER DISCLOSE TO YOU AT OR BEFORE THE TIME THE CONTRACT IS ENTERED INTO, OR WITHIN 20 CALENDAR DAYS OF ENTERING INTO THE CONTRACT, CERTAIN INFORMATION CONCERNING THE DEVELOPMENT IN WHICH THE LOT YOU ARE PURCHASING IS LOCATED. THE CONTENT OF THE INFORMATION TO BE DISCLOSED IS SET FORTH IN §11B-106(B) OF THE ACT (THE "MHAA INFORMATION") AS FOLLOWS:

<u>§11B-106 (B THE VENDOR SHALL PROVIDE THE PURCHASER THE FOLLOWING INFORMATION IN</u> <u>WRITING:</u>

(1) A STATEMENT AS TO WHETHER THE LOT IS LOCATED WITHIN A DEVELOPMENT;

(2) (I) THE CURRENT MONTHLY FEES OR ASSESSMENTS IMPOSED BY THE HOMEOWNERS ASSOCIATION UPON THE LOT;

(II) THE TOTAL AMOUNT OF FEES, ASSESSMENTS, AND OTHER CHARGES IMPOSED BY THE HOMEOWNERS ASSOCIATION UPON THE LOT DURING THE PRIOR FISCAL YEAR OF THE HOMEOWNERS ASSOCIATION; AND

(III) A STATEMENT OF WHETHER ANY OF THE FEES, ASSESSMENTS, OR OTHER CHARGES AGAINST THE LOT ARE DELINQUENT;

(3) THE NAME, ADDRESS, AND TELEPHONE NUMBER OF THE MANAGEMENT AGENT OF THE HOMEOWNERS ASSOCIATION, OR OTHER OFFICER OR AGENT AUTHORIZED BY THE HOMEOWNERS ASSOCIATION TO PROVIDE TO MEMBERS OF THE PUBLIC, INFORMATION REGARDING THE HOMEOWNERS ASSOCIATION AND THE DEVELOPMENT, OR A STATEMENT THAT NO AGENT OR OFFICER IS PRESENTLY SO AUTHORIZED BY THE HOMEOWNERS ASSOCIATION;

(4) A STATEMENT AS TO WHETHER THE OWNER HAS ACTUAL KNOWLEDGE OF:

©2020 The Greater Capital Area Association of REALTORS®, Inc.

This Recommended Form is the property of The Greater Capital Area Association of REALTORS®, Inc. and is for use by members only. Previous editions of this Form should be destroyed.

(I) THE EXISTENCE OF ANY UNSATISFIED JUDGMENTS OR PENDING LAWSUITS AGAINST THE
<u>HOMEOWNERS ASSOCIATION; AND</u> (II) ANY PENDING CLAIMS, COVENANT VIOLATIONS, ACTIONS, OR NOTICES OF DEFAULT AGAINST THE LOT; AND
(5) A COPY OF; (I) THE ARTICLES OF INCORPORATION, THE DECLARATION, AND ALL RECORDED COVENANTS AND RESTRICTIONS OF THE PRIMARY DEVELOPMENT, AND OF OTHER RELATED DEVELOPMENTS TO THE EXTENT REASONABLY AVAILABLE, TO WHICH THE PURCHASER SHALL BECOME OBLIGATED ON BECOMING AN OWNER OF THE LOT, INCLUDING A STATEMENT THAT THESE OBLIGATIONS ARE ENFORCEABLE AGAINST AN OWNER'S TENANTS, IF APPLICABLE; AND
(II) THE BYLAWS AND RULES OF THE PRIMARY DEVELOPMENT, AND OF OTHER RELATED DEVELOPMENTS TO THE EXTENT REASONABLY AVAILABLE, TO WHICH THE PURCHASER SHALL BECOME OBLIGATED ON BECOMING AN OWNER OF THE LOT, INCLUDING A STATEMENT THAT THESE OBLIGATIONS ARE ENFORCEABLE AGAINST AN OWNER AND THE OWNER'S TENANTS, IF APPLICABLE.
IF YOU HAVE NOT RECEIVED ALL OF THE MHAA INFORMATION FIVE (5) CALENDAR DAYS OR MORE BEFORE ENTERING INTO THE CONTRACT, YOU HAVE FIVE (5) CALENDAR DAYS TO CANCEL THIS CONTRACT AFTER RECEIVING ALL OF THE MHAA INFORMATION. YOU MUST CANCEL THE CONTRACT IN WRITING, BUT YOU DONOT HAVE TO STATE A REASON.
THE SELLER MUST ALSO PROVIDE YOU WITH NOTICE OF ANY CHANGES IN MANDATORY FEES EXCEEDING 10% OF THE AMOUNT PREVIOUSLY STATED TO EXIST AND COPIES OF ANY OTHER SUBSTANTIAL AND MATERIAL AMENDMENT TO THE INFORMATION PROVIDED TO YOU. YOU HAVE THREE (3) CALENDAR DAYS TO CANCEL THIS CONTRACT AFTER RECEIVING NOTICE OFANY CHANGES IN MANDATORY FEES, OR COPIES OF ANY OTHER SUBSTANTIAL AND
MATERIAL AMENDMENT TO THE MHAA INFORMATION WHICH ADVERSELY AFFECTS YOU. IF YOU DO CANCEL THE CONTRACT YOU WILL BE ENTITLED TO A REFUND OF ANY DEPOSIT YOU MADE ON ACCOUNT OF THE CONTRACT. HOWEVER, UNLESS YOU RETURN THE MHAA INFORMATION TO THE SELLER WHEN YOU CANCEL THE CONTRACT, THE SELLER MAY KEEP OUT OF YOUR DEPOSIT THE COST OF REPRODUCING THE MHAA INFORMATION, OR \$100, WHICHEVER AMOUNT IS LESS.
BY PURCHASING A LOT WITHIN THIS DEVELOPMENT, YOU WILL AUTOMATICALLY BE SUBJECT TO VARIOUS RIGHTS, RESPONSIBILITIES, AND OBLIGATIONS, INCLUDING THE OBLIGATION TO PAY CERTAIN ASSESSMENTS TO THE HOMEOWNERS ASSOCIATION WITHIN THE DEVELOPMENT, THE LOT YOU ARE PURCHASING MAY HAVE RESTRICTIONS ON:
 (1) ARCHITECTURAL CHANGES, DESIGN, COLOR, LANDSCAPING, OR APPEARANCE; (2) OCCUPANCY DENSITY; (3) KIND, NUMBER, OR USE OF VEHICLES; (4) RENTING, LEASING, MORTGAGING, OR CONVEYING PROPERTY; (5) COMMERCIAL ACTIVITY; OR (6) OTHER MATTERS.
YOU SHOULD REVIEW THE MHAA INFORMATION CAREFULLY TO ASCERTAIN YOUR RIGHTS, RESPONSIBILITIES, AND OBLIGATIONS WITHIN THE DEVELOPMENT. DocuSigned by: 2/24/2021 2/24/2021 2/24/2021
Jerry Sotion2/24/20212/24/2021Sell@FEFFFD11CD54C8DateSell@f84C5BF2EE4B4DateTerry A GotzonPeng GotzonDate

©2020 The Greater Capital Area Association of REALTORS®, Inc.

This Recommended Form is the property of The Greater Capital Area Association of REALTORS®, Inc. and is for use by members only.

Previous editions of this Form should be destroyed.

PART II - RESALE ADDENDUM:

The Contract of Sale dated		,between
Seller	Terry A Gotzon, Peng Gotzon	and
Buyer		is

hereby amended by the incorporation of Parts I and II herein, which shall supersede any provisions to the contrary in the Contract.

- <u>DEED AND TITLE/TITLE</u>: Paragraph is amended to include the agreement of the Buyer to take title subject to commonly
 acceptable easements, covenants, conditions and restrictions of record contained in HOA instruments, and the right of other
 owners in the Common Elements of the HOA and the operation of the HOA.
- 2. <u>PAYMENT OF FEES AND ASSESSMENTS</u>: Buyer agrees to pay such Fees and/or other Special Assessments as the Board of Directors or Association of the HOA may from time to time assess against the Unit, Parking Space and Storage Unit (as applicable) for the payment of operating and maintenance or other proper charges. Regarding any existing or levied but not yet collected Special Assessments: Seller agrees to pay at the time of Settlement, any Special Assessments as disclosed in the Current Fees and Assessments Paragraph unless otherwise agreed herein:
- 3. <u>ASSUMPTION OF HOA OBLIGATIONS</u>: Buyer hereby agrees to assume each and every obligation of, to be bound by and to comply with the covenants and conditions contained in the HOA instruments and with the Rules and Regulations and covenants and restrictions of the HOA, from and after the date of settlement hereunder.
- 4. <u>RIGHT TO CANCEL</u>: Buyer shall have the right for a period of five (5) days following Buyer's receipt of the HOA documents and statements referred to in the HOA Documents Paragraph to cancel this Contract by giving Notice thereof to Seller. In the event that such HOA documents and statements are delivered to Buyer on or prior to the ratification of this Contract by Buyer, such five (5) day period shall commence upon ratification of this Contract. If the HOA documents are not delivered to Buyer within the 20-day time period referred to in the HOA Documents Paragraph, Buyer shall have the option to cancel this Contract by giving Notice thereof to Seller prior to receipt by Buyer of such HOA documents and statements. Pursuant to the provisions of this paragraph, in no event may the Buyer have the right to cancel this Contract after Settlement.

Seller (sign only after Buyer) Terry A Gotzon	Date	Buyer	Date
Seller (sign only after Buyer) Peng Gotzon	Date	Buyer	Date

©2020 The Greater Capital Area Association of REALTORS®, Inc.

This Recommended Form is the property of The Greater Capital Area Association of REALTORS®, Inc. and is for use by members only.

Previous editions of this Form should be destroyed.





Lead Paint -Federal Disclosure of Lead-Based Paint and Lead-Based Paint Hazards for SALES

(Required for the SALE of all properties in the U.S. with any existing part built prior to 1978)

PROPERTY ADDRESS: 15918 Chieftain Ave, Rockville, MD 20855-2134

There are parts of the property that still exist that were built prior to 1978 OR X No parts of the property were built prior to 1978 OR Construction dates are unknown. If any part of the property was constructed prior to 1978 or if construction dates are unknown, this disclosure is required. If the entire property was built in 1978 or later, this disclosure is not required.

LEAD WARNING STATEMENT FOR BUYERS: Every purchaser of any interest in residential real property on which a residential dwelling was built prior to 1978 is notified that such property may present exposure to lead from lead-based paint that may place young children at risk of developing lead poisoning. Lead poisoning in young children may produce permanent neurological damage, including learning disabilities, reduced intelligence quotient, behavioral problems, and impaired memory. Lead poisoning also poses a particular risk to pregnant women. The seller of any interest in residential real property is required to provide the buyer with any information on lead-based paint hazards from risk assessments or inspections in the seller's possession and notify the buyer of any known lead-based paint hazards. A risk assessment or inspection for possible lead-based paint hazards is recommended prior to purchase.

SELLER'S DISCLOSURE:

(A) Presence of lead-based paint and/or lead-based paint hazards

Known lead-based paint and/or lead-based paint hazards are present in the housing (explain):

OR

X Seller has no knowledge of lead-based paint and/or leadbased paint hazards in the housing.

(B) Records and reports available to the Seller:

Seller has provided Buyer with all available records and reports pertaining to lead-based paint and/or lead-based paint hazards in the housing (list documents below):

OR

X Seller has **no reports or records** pertaining to lead - based paint and/or lead-based paint hazards in the housing.

BUYER'S ACKNOWLEDGMENT:

(Buyer to initial all lines as appropriate)

- (C) _____ Buyer has read the Lead Warning Statement above.
- (D) _____ Buyer has read Paragraph B and acknowledges receipt of copies of any information listed therein, if any.
- (E) _____ Buyer has received the pamphlet Protect Your Family From Lead in Your Home (required).
- (F) / Buyer has (check one below):
- Received a l0-day opportunity (or mutually agreed upon period) to conduct a risk assessment or inspection for the presence of lead-based paint and/or lead-based paint hazards; **OR**
- Waived the opportunity to conduct a risk assessment or inspection for the presence of lead-based paint and/or lead-based paint hazards.

AGENT'S ACKNOWLEDGMENT: (Agent to initial)

(G)

Agent has informed the Seller of the Seller's obligations under 42 U.S.C. 4852d and is aware of his/her responsibility to ensure compliance.

CERTIFICATION OF ACCURACY: The following parties have reviewed the information above and certify, to the best of their knowledge, that the information provided by the signatory is true and accurate.

1... Makan 2/24/2021

Jerry Joyon				
Seller _{BEEEEED11CD54C8}		Date	Buyer	Date
Terry Acchiggenby:				
A	2/24/2021			
Seller ^{86184C5BF2EE4B4}		Date	Buyer	Date
Pengodusitiken by:				
Robert Kerxton	2/24/2021			
Agona 6600 Setber, 9if any		Date	Agent for Buyer, if any	Date
Robert Kerxton				
GCAAR # 907A: Federal Lead	2016, The Greater Capital	Area Associa	ation of REALTORS®, Inc.	2/2016
Paint Sales Disclosure -MC &	This Recommended Form is the prope	rty of the Gr	eater Capital Area Association of REALTORS®, Inc.	
DC	and is for use by REALTO	R members of	only. Previous editions of this Form should be destroyed.	
RE/MAX, 3300 Olney-Sandy Spring Rd	Olney MD 20832		Phone: (301)785-9075 Fax: 3017748302	15918 Chieftain Ave
Robert Kerxton	Produced with Lone Wolf Transactions (zi	Form Edition)	231 Shearson Cr. Cambridge, Ontario, Canada N1T 1J5 www.lwolf.com	





NOTICE TO BUYER AND SELLER OF BUYER'S RIGHTS AND SELLER'S OBLIGATIONS UNDER MARYLAND'S SINGLE FAMILY RESIDENTIAL PROPERTY CONDITION DISCLOSURE LAW

ADDENDUM #	dated	to the Contract of Sale between
Buyer		
and Seller	Terry A Gotzon, Peng Gotzon	for the Property
known as 15918 Chieftain A	ve, Rockville, MD 20855-2134	

NOTE: This notice does not apply to: (1) the initial sale of single family residential property which has never been occupied, or for which a certificate of occupancy has been issued within one year prior to the date of the Contract; (2) a transfer that is exempt from the transfer tax under Subsection 13-207of the Tax-Property Article, except land installments contracts of sale under Subsection 13-207(a)(11) of the Tax-Property Article and options to purchase real property under Subsection 13-207(a)(12) of the Tax-Property Article; (3) a sale by a lender or an affiliate or subsidiary of a lender that acquired the real property by foreclosure or deed in lieu of foreclosure; (4) a sheriff's sale, tax sale, or sale by foreclosure, partition or by court appointed truste; (5) a transfer by a fiduciary in the course of the administration of a decedent's estate, guardianship, conservatorship, or trust; (6) a transfer of single family residential real property to be converted by the buyer into a use other than residential use or to be demolished; or (7) a sale of unimproved real property.

Section 10-702 of the Real Property Article of the Annotated Code of Maryland ("Section 10-702") requires that a seller of a single family residential property ("the property") deliver to each buyer, on or before entering into a contract of sale, on a form published and prepared by the Maryland Real Estate Commission, **EITHER**:

(A) A written property condition disclosure statement listing all defects including latent defects, or information of which the seller has actual knowledge in relation to the following:

(i) Water and sewer systems, including the source of household water, water treatment systems, and sprinkler systems;

(ii) Insulation;

(iii) Structural systems, including the roof, walls, floors, foundation and any basement;

(iv) Plumbing, electrical, heating, and air conditioning systems;

(v) Infestation of wood-destroying insects;

(vi) Land use matters;

(vii) Hazardous or regulated materials, including asbestos, lead-based paint, radon, underground storage tanks, and licensed landfills;

- (viii) Any other material defects, including latent defects, of which the seller has actual knowledge;
- (ix) Whether the smoke alarms:

1. will provide an alarm in the event of a power outage;

2. are over 10 years old; and

3. if battery operated, are sealed, tamper resistant units incorporating a silence/hush button and use long-life batteries as required in all Maryland homes by 2018; and

(x) If the property relies on the combustion of a fossil fuel for heat, ventilation, hot water, or clothes dryer operation, whether a carbon monoxide alarm is installed on the property.

"Latent defects" under Section 10-702 means material defects in real property or an improvement to real property that:

(i) A buyer would not reasonably be expected to ascertain or observe by a careful visual inspection, and(ii) Would pose a threat to the health or safety of the buyer or an occupant of the property, including a tenant or invitee of the buyer;

OR

(B) A written disclaimer statement providing that:

(i) Except for latent defects of which the seller has actual knowledge, the seller makes no representations or warranties as to the condition of the real property or any improvements on the real property; and

(ii) The buyer will be receiving the real property "as is," with all defects, including latent defects, that may exist, except as otherwise provided in the contract of sale of the property.

©2016, The Greater Capital Area Association of REALTORS®, Inc.

This recommended form is the property of The Greater Capital Area Association of REALTORS®, Inc. and is for use by members only.

At the time the disclosure or disclaimer statement is delivered to you ("the buyer"), you are required to date and sign a written acknowledgement of receipt on the disclosure or disclaimer statement which shall be included in or attached to the contract of sale.

Section 10-702 further provides that a buyer who receives the disclosure or disclaimer statement on or before entering into a contract of sale does not have the right to rescind the contract based upon the information contained in the disclosure or disclaimer statement.

You are hereby notified that, in certain circumstances, you have the right to rescind your contract with the seller if the seller fails to deliver to you the written property condition disclosure or disclaimer statement. Section 10-702 provides that a buyer who does not receive the disclosure or disclaimer statement on or before entering into the contract has the unconditional right, upon written notice to the seller or seller's agent:

- (i) To rescind the contract at any time before the receipt of the disclosure or disclaimer statement or within 5 days following receipt of the disclosure or disclaimer statement; and
- (ii) To the immediate return of any deposits made on account of the contract.

Your right to rescind the contract under Section 10-702 terminates if not exercised before making a written application to a lender for a mortgage loan, if the lender discloses in writing at or before the time application is made that the right to rescind terminates on submission of the application or within 5 days following receipt of a written disclosure from a lender who has received your application for a mortgage loan, if the lender's disclosure states that your right to rescind terminates at the end of that 5 day period.

Your rights as a buyer under Section 10-702 may not be waived in the contract and any attempted waiver is void. Your rights as the buyer to terminate the contract under Section 10-702 are waived conclusively if not exercised before:

- (i) Closing or occupancy by you, whichever occurs first, in the event of a sale; or
- (ii) Occupancy, in the event of a lease with option to purchase.

The information contained in the property condition disclosure statement is the representation of the seller and not the representation of the real estate broker or sales person, if any. A disclosure by the seller is not a substitute for an inspection by an independent professional home inspection company. You should consider obtaining such an inspection. The information contained in a disclosure statement by the seller is not a warranty by the seller as to the condition of the property of which condition the seller has no actual knowledge or other condition, including latent defects, of which the seller has no actual knowledge. The seller is not required to undertake or provide an independent investigation or inspection of the property in order to make the disclosures required by Section 10-702. The seller is not liable for an error, inaccuracy or omission in the disclosure statement if the error, inaccuracy or omission was based upon information that was not within the actual knowledge of the seller or was provided to the seller by a third party as specified in Section 10-702 (i) or (j).

You may wish to obtain professional advice about the property or obtain an inspection of the property.

The undersigned buyer(s) and seller(s) acknowledge receipt of this notice on the date indicated below and acknowledge that the real estate licensee(s) named below have informed the buyer(s) and the seller(s) of the buyer(s)' rights and the seller(s)' obligations under Section 10-702.

Jerry Gotzon	2/24/2021			
Seller se Signature		Date	Buyer's Signature	Date
Terry Asign the Sign of Sign o	2/24/2021			
Selles's Signature4 Docusioned by:		Date	Buyer's Signature	Date
Peng Gotzon Robert Kerxton	2/24/2021			
Agent&Signatures Robert Kerxton		Date	Agent's Signature	Date

©2016, The Greater Capital Area Association of REALTORS®, Inc.

This recommended form is the property of The Greater Capital Area Association of REALTORS®, Inc. and is for use by members only.

Previous editions of those forms should be destroyed.

GCAAR Form #1342 Notice to Parties, Property Disclosure - MC

Page 2 of 2

Produced with zipForm® by zipLogix 18070 Fifteen Mile Road, Fraser, Michigan 48026 www.zipLogix.com

15918 Chieftain





MARYLAND RESIDENTIAL PROPERTY DISCLOSURE AND DISCLAIMER STATEMENT

Property Address: 15918 Chieftain Ave, Rockville, MD 20855-2134

Legal Description:

NOTICE TO SELLER AND PURCHASER

Section 10-702 of the Real Property Article, *Annotated Code of Maryland*, requires the seller of certain residential real property to furnish to the purchaser either (a) a RESIDENTIAL PROPERTY DISCLAIMER STATEMENT stating that the seller is selling the property "as is" and makes no representations or warranties as to the condition of the property or any improvements on the real property, except as otherwise provided in the contract of sale, or in a listing of latent defects; or (b) a RESIDENTIAL PROPERTY DISCLOSURE STATEMENT disclosing defects or other information about the condition of the real property actually known by the seller. Certain transfers of residential property are excluded from this requirement (see the exemptions listed below).

10-702. EXEMPTIONS. The following are specifically excluded from the provisions of §10-702:

- 1. The initial sale of single family residential real property:
 - A. that has never been occupied; or
 - B. for which a certificate of occupancy has been issued within 1 year before the seller and buyer enter into a contract of sale;
- 2. A transfer that is exempt from the transfer tax under §13-207 of the Tax-Property Article, except land installment contracts of sales under §13-207(a) (11) of the Tax-Property Article and options to purchase real property under §13-207(a)(12) of the Tax-Property Article;
- 3. A sale by a lender or an affiliate or subsidiary of a lender that acquired the real property by foreclosure or deed in lieu of foreclosure;
- 4. A sheriff's sale, tax sale, or sale by foreclosure, partition, or by court appointed trustee;
- 5. A transfer by a fiduciary in the course of the administration of a decedent's estate, guardianship. conservatorship, or trust;
- 6. A transfer of single family residential real property to be converted by the buyer into use other than residential use or to be demolished; or
- 7. A sale of unimproved real property.

Section 10-702 also requires the seller to disclose information about latent defects in the property that the seller has actual knowledge of. The seller must provide this information even if selling the property "as is." "Latent defects" are defined as: Material defects in real property or an improvement to real property that:

- (1) A purchaser would not reasonably be expected to ascertain or observe by a careful visual inspection of the real property; and
- (2) Would pose a direct threat to the health or safety of:
 - (i) the purchaser; or
 - (ii) an occupant of the real property, including a tenant or invitee of the purchaser.

MARYLAND RESIDENTIAL PROPERTY DISCLOSURE STATEMENT

NOTICE TO SELLERS: Complete and sign this statement only if you elect to disclose defects, including latent defects, or other information about the condition of the property actually known by you; otherwise, sign the Residential Property Disclaimer Statement. You may wish to obtain professional advice or inspections of the property; however, you are not required to undertake or provide any independent investigation or inspection of the property in order to make the disclosure set forth below. The disclosure is based on your personal knowledge of the condition of the property at the time of the signing of this statement.

NOTICE TO PURCHASERS: The information provided is the representation of the Sellers and is based upon the actual knowledge of Sellers as of the date noted. Disclosure by the Sellers is not a substitute for an inspection by an independent home inspection company, and you may wish to obtain such an inspection. The information contained in this statement is not a warranty by the Sellers as to the condition of the property of which the Sellers have no knowledge or other conditions of which the Sellers have no actual knowledge.

How long have you owned the property? **5+ years**

Property System:	Water, Sewage,	Heating & A	Air Condition	ing (Answer all	that apply)		
Water Supply	[🗙] Public	[]] Well	[] Other			
Sewage Disposal	[🗙] Public	[]] Septic System	approved for	(# bedrooms)	Other Type	
			1	Area Association of R this Form should be	,		
GCAAR Form #912 - M	AD - Property Disclosu	ure/Disclaimer	I	Page 1 of 4			10/19
FORM: MREC/DLLR:							
RE/MAX, 3300 Olney-Sandy Robert Kerxton	. 0		zipLogix 18070 Fiftee	en Mile Road, Fraser, Mi	Phone: (301)785-9075 chigan 48026 <u>www.zipLogix.cor</u>	Fax: 3017748302	15918 Chieftain

DocuSign Envelope ID: 2A3645EA-1CA4-47C1-B166-80F9A6076C2D

Air Conditioning [] Oil [] Natural Gas []] Electric [] Heat Pump Age [] Other Zoned K Electric [] Heat Pump Age [] Other Zoned] Electric Capacity Age [] Other [] Other
Please indicate your actual knowledge with r	espect to the following:
1. Foundation: Any settlement or other problems? Comments:	
2. Basement: Any leaks or evidence of moisture? Comments:	
3. Roof: Any leaks or evidence of moisture? Type of Roof: Age 201: Comments:	5
Comments:	od? []Yes [X]No []Unknown
4. Other Structural Systems, including exterior walls and Comments:] Yes [X] No [] Unknown
5. Plumbing System: Is the system in operating condition Comments:	? [X] Yes [] No [] Unknown
6. Heating Systems: Is heat supplied to all finished rooms Comments:	[X] Yes [] No [] Unknown
	ished rooms? [X] Yes [] No [] Unknown [] Does Not Apply
8. Electric Systems: Are there any problems with electric. [] Yes [X] No [] Unknown Comments:	
8A. Will the smoke alarms provide an alarm in the evolution of the smoke alarms over 10 years old? [1] Years of the smoke alarms are battery operated, are they sugges use long-life batteries as required in all Maryland Home Comments:	es [X] No ealed, tamper resistant units incorporating a silence/hush button, which mes by 2018? [] Yes [] No {X} Unknown
9. Septic Systems: Is the septic system functioning proper When was the system last pumped? Date Comments:	[] Unknown
10. Water Supply: Any problem with water supply? Comments:	[]Yes [X]No []Unknown
Home water treatment system: Comments:	[] Yes [X] No [] Unknown
Fire sprinkler system: Comments:	[X] Yes [] No [] Unknown [] Does Not Apply
Are the systems in operating condition? Comments:	[X] Yes [] No [] Unknown

©2019 The Greater Capital Area Association of REALTORS®, Inc.

Previous editions of this Form should be destroyed.

11. Insulation:							
In exterior walls?							
In ceiling/attic?							
In any other areas?		[X] No	Where?				
Comments:							
12. Exterior Drainage: Does [] Yes [X] Comments:	No [] U	nknown			-		
Comments: Are gutters and do Comments:	wnspouts in goo	od repair?	[X] Yes		[] Unknown		
13. Wood-destroying insect Comments:	-	-	-			[] Unknown	n
Any treatments or Any warranties? Comments:		[] Yes [] Yes	[X] No	[] Unknown [] Unknown			
14. Are there any hazardous underground storage tanks, If yes, specify below Comments:	or other contam	nination) on the	he property?	[]Yes			· •
 15. If the property relies o monoxide alarm installed in [X] Yes [] Comments: 	the property?	nknown				othes dryer oper	ration, is a carbor
16. Are there any zoning vi unrecorded easement, excep If yes, specify below Comments:	ot for utilities, o	n or affecting	, the property?	[] Yes			
unrecorded easement, excep If yes, specify below Comments: 16A. If you or a contract local permitting office?	ot for utilities, o or have made [] Yes	n or affecting improvemer [] N	the property?	[] Yes erty, were the so Not Apply	[X] No	[] Unknown	n
unrecorded easement, excep If yes, specify below Comments: 16A. If you or a contract	or have made [] Yes in a flood zor [X] No	n or affecting improvemer [] N ne, conservat [] Unkno	the property? Ats to the prop To [X] Doo ion area, wetlan own If ye	[] Yes erty, were the ss Not Apply nd area, Chesa	[X] No e required per [] Unkn apeake Bay cri	[] Unknown	n om the county of esignated Historia
unrecorded easement, exception in the property located District? [19] Yes Comments:	or have made [] Yes in a flood zor [X] No o any restriction	n or affecting improvemer [] N ne, conservat [] Unkno	the property? Ats to the prop To [X] Doo ion area, wetlan own If ye	[] Yes erty, were the es Not Apply and area, Chesa es, specify belo	[X] No e required per [] Unkn apeake Bay cri ow or any other typ	[] Unknown	om the county of esignated Historic
unrecorded easement, excepting yes, specify below Comments:	or have made [] Yes in a flood zor [X] No o any restriction [] No erial defects, inc	n or affecting improvemen [] N ne, conservat [] Unkno n imposed by [] Unkno cluding latent	t defects, affecti	[] Yes erty, were the es Not Apply and area, Chesa es, specify belo s Association es, specify belo	[X] No e required per [] Unkn apeake Bay cri w or any other typ	[] Unknown	om the county o
unrecorded easement, excep If yes, specify below Comments:	or have made [] Yes in a flood zor [X] No o any restrictior [] No erial defects, inc [X] No	n or affecting improvemer []N ne, conservat []Unkno n imposed by []Unkno cluding latent []Unkno	the property? Ats to the prop to [X] Dod ion area, wetlat own If ye a Home Owner own If ye t defects, affection wn	[] Yes erty, were the es Not Apply and area, Chesa es, specify belo s Association es, specify belo	[X] No e required per [] Unkn apeake Bay cri w or any other typ	[] Unknown	om the county of esignated Historic
unrecorded easement, excep If yes, specify below Comments:	or have made []Yes in a flood zor [X]No o any restrictior []No erial defects, inc [X]No ish to disclose	n or affecting improvemer []] N ne, conservat [] Unkno n imposed by [] Unkno cluding latent [] Unkno e the condit	the property? Ats to the prop To [X] Dod ion area, wetlan own If ye a Home Owner own If ye t defects, affection own	[] Yes erty, were the es Not Apply and area, Chesa es, specify belo s Association of es, specify belo ng the physica	[X] No e required per [] Unkn apeake Bay cri w or any other typ w l condition of t	[] Unknown	n om the county o esignated Historio association?
unrecorded easement, excep If yes, specify below Comments:	or have made []Yes in a flood zor [X]No o any restriction []No erial defects, ind [X]No ish to disclose SURE STAT dge having ca te as of the c pationssunder	n or affecting improvemer []N ne, conservat []Unkno n imposed by []Unkno cluding latent []Unkno cluding latent []Unkno e the condit EMENT. arefully exi late signed §10-702 o	the property? Ats to the prop To [X] Dod ion area, wetlan own If ye a Home Owner own If ye t defects, affection ion of other b amined this s . The seller(s	[] Yes erty, were the es Not Apply and area, Chesa es, specify belo s Association of es, specify belo ng the physica uildings on t tatement, in) further acl	[X] No e required per [] Unkn apeake Bay crive or any other type or any other type or any other type and the property of cluding any knowledge th	[] Unknown mits pulled fro own itical area or Do pe of community he property? on a separate I comments, and hat they have	m the county of esignated Historic association? RESIDENTIAL nd verify that i been informed
unrecorded easement, excep If yes, specify below Comments:	or have made []Yes in a flood zor [X]No o any restriction []No erial defects, ind [X]No ish to disclose SURE STAT dge having ca te as of the c pationssunder	n or affecting improvemer []N ne, conservat []Unkno n imposed by []Unkno cluding latent []Unkno cluding latent []Unkno e the condit EMENT. arefully exi late signed §10-702 o	the property? to the prop to [X] Doc ion area, wetlar ion area, wetlar wm If ye a Home Owner own If ye t defects, affection ion of other b amined this s . The seller(s f the Marylar	[] Yes erty, were the es Not Apply and area, Chesa es, specify belo s Association of es, specify belo ng the physica uildings on t tatement, in) further acl ad Real Prop	[X] No e required per [] Unkn apeake Bay cri apeake Bay cri ow or any other typ ow l condition of t he property of cluding any cnowledge th erty Article.	[] Unknown mits pulled fro own itical area or Do pe of community he property? on a separate I comments, and hat they have	m the county of esignated Historic v association? RESIDENTIAL nd verify that in been informed
unrecorded easement, excep If yes, specify below Comments:	or have made []Yes in a flood zor [X]No o any restriction []No erial defects, ind [X]No ish to disclose SURE STAT dge having ca te as of the c pationssunder	n or affecting improvemer []N ne, conservat []Unkno n imposed by []Unkno cluding latent []Unkno cluding latent []Unkno e the condit EMENT. arefully exi late signed §10-702 o	the property? Ats to the prop To [X] Dod ion area, wetlan own If ye a Home Owner own If ye t defects, affection ion of other b amined this s . The seller(s	[] Yes erty, were the es Not Apply and area, Chesa es, specify belo s Association of es, specify belo ng the physica uildings on t tatement, in) further acl ad Real Prop	[X] No e required per [] Unkn apeake Bay cri apeake Bay cri ow or any other typ ow l condition of t he property of cluding any cnowledge th erty Article.	[] Unknown mits pulled fro own itical area or Do pe of community he property? on a separate I comments, and hat they have	m the county of esignated Historic association? RESIDENTIAL nd verify that it been informed

 $\ensuremath{\mathbb{C}2019}$ The Greater Capital Area Association of REALTORS®, Inc.

Previous editions of this Form should be destroyed.

The purchaser(s) acknowledge receipt of a copy of this disclosure statement and further acknowledge that they have been informed of their rights and obligations under §10-702 of the Maryland Real Property Article.

Purchaser	Date
Purchaser	Date

MARYLAND RESIDENTIAL PROPERTY DISCLAIMER STATEMENT

NOTICE TO SELLER(S): Sign this statement only if you elect to sell the property without representations and warranties as to its condition, except as otherwise provided in the contract of sale and in the listing of latent defects set forth below; otherwise, complete and sign the RESIDENTIAL PROPERTY DISCLOSURE STATEMENT.

Except for the latent defects listed below, the undersigned seller(s) of the real property make no representations or warranties as to the condition of the real property or any improvements thereon, and the purchaser will be receiving the real property "as is" with all defects, including latent defects, which may exist, except as otherwise provided in the real estate contract of sale. The seller(s) acknowledge having carefully examined this statement and further acknowledge that they have been informed of their rights and obligations under §10-702 of the Maryland Real Property Article.

Section 1-702 also requires the seller to disclose information about latent defects in the property that the seller has actual knowledge of. The seller must provide this information even if selling the property "as is." "Latent defects" are defined as: Material defects in real property or an improvement to real property that:

- (1) A purchaser would not reasonably be expected to ascertain or observe by a careful visual inspection of the real property; and
- (2) Would pose a direct threat to the health or safety of:
 - (i) the purchaser; or
 - (ii) an occupant of the real property, including a tenant or invitee of the purchaser.

Does the seller(s) has actual knowledge of any latent defects? [] Yes [] No If yes, specify:

Seller	Date	
Terry A Gotzon		
Seller	Date	
Peng Gotzon		
	py of this disclaimer statement and further acknowledg ions under §10-702 of the Maryland Real Property Artic	
Purchaser	Date	
Purchaser	Date	
	r Capital Area Association of REALTORS®, Inc. ditions of this Form should be destroyed.	
GCAAR Form #912 - MD - Property Disclosure/Disclaimer FORM: MREC/DLLR: Rev 10/1/2019	Page 4 of 4	10/19

15918 Chieftain





Regulations, Easements and Assessments (REA) Disclosure and Addendum

(Required for all Listing Agreements and Sales Contracts in Montgomery County)

The Contra	ct of Sale dated	, Address		15918 Chie	ftain Ave		
City	Rockville	, State	MD	Zip	20855-2134		between
Seller	Te	erry A Gotzon, Peng G	otzon				and
Buyer						is	hereby
amended by the incorporation of this Addendum, which shall supersade any provisions to the contrary in the Contract							

amended by the incorporation of this Addendum, which shall supersede any provisions to the contrary in the Contract.

Notice to Seller and Buyer: This Disclosure/Addendum to be completed by the Seller shall be available to prospective buyers prior to making a purchase offer and will become a part of the sales contract for the sale of the Property. The information contained herein is the representation of the Seller. The content in this form is not all-inclusive, and the Paragraph headings of this Agreement are for convenience and reference only, and in no way define or limit the intent, rights or obligations of the parties. Please be advised that web site addresses, personnel and telephone numbers do change and GCAAR cannot confirm the accuracy of the information contained in this form. When in doubt regarding the provisions or applicability of a regulation, easement or assessment, information should be verified with the appropriate government agency. Further information may be obtained by contacting staff and websites of appropriate authorities:

- Montgomery County Government, 101 Monroe Street, Rockville, MD, 20850.
- Main Telephone Number: 311 or 240-777-0311 (TTY 240-251-4850). Web site: www.MC311.com
- Maryland-National Capital Area Park and Planning Commission (M-NCPPC),
- 8787 Georgia Avenue, Silver Spring, MD, 20910. Main number: 301-495-4600. Web site: www.mc-mncppc.org City of Rockville, City Hall, 111 Maryland Ave, Rockville, MD 20850. •
- Main telephone number: 240-314-5000. Web site: www.rockvillemd.gov
- 1. DISCLOSURE/DISCLAIMER STATEMENT: A property owner may be exempt from Maryland Residential Property Disclosure Act as defined in the Maryland Residential Property Disclosure and Disclaimer Statement. Is Seller exempt from the Maryland Residential Property Disclosure Act? **Yes NON** If no, see attached Maryland Residential Disclosure and Disclaimer Statement. If yes, reason for exemption:
- 2. SMOKE DETECTORS: Maryland law requires that ALL smoke alarms be less than 10 years from date of manufacture. Also, BATTERY-ONLY operated smoke alarms must be sealed units incorporating a silence/hush button and long-life batteries. Pursuant to Montgomery County Code, the Seller is required to have working smoke alarms. Requirements for the location of the alarms vary according to the year the Property was constructed. For a matrix of the requirements see: www.montgomerycountymd.gov/mcfrsinfo/resources/files/laws/smokealarmmatrix_2013.pdf. In addition, Maryland law requires the following disclosure: This residential dwelling unit contains alternating current (AC) electric service. In the event of a power outage, an alternating current (AC) powered smoke detector will NOT provide an alarm. Therefore, the Buyer should obtain a dual-powered smoke detector or a battery-powered smoke detector.
- **MODERATELY-PRICED DWELLING UNIT:** Is the Property part of the Moderately-Priced Dwelling Unit Program in Montgomery 3. County, the City of Rockville, or the City of Gaithersburg? Ves Note: Note: Seller shall indicate month and year of initial offering: . If initial offering is after March 20, 1989, the prospective Buyer and Seller should contact the appropriate jurisdictional agency to ascertain the legal buying and selling restrictions on the Property.
- 4. **RADON DISCLOSURE:** A radon test must be performed on or before the Settlement Date of a "Single Family Home" in accordance with Montgomery County Code Section 40-13C (see http://www.montgomerycountymd.gov/green/air/radon.html for details) A Single Family Home means a single family detached or attached residential building. Single Family home does not include a residential unit that is part of a condominium regime or a cooperative housing corporation. The Seller of a Single Family Home (unless otherwise exempt below) is required to provide the Buyer, on or before Settlement Date, a copy of radon test results performed less than one year before Settlement Date, or to permit the Buyer to perform a radon test, but regardless, a radon test MUST be performed and both Seller and Buyer MUST receive a copy of the radon test results. If Buyer elects not to or fails to perform a radon test, the Seller is mandated to perform the test and provide the results to the Buyer on or before Settlement Date.

Is Seller exempt from the Radon Test disclosure? Ves Noto. If yes, reason for exemption:

©2019 The Greater Capital Area Association of REALTORS®, Inc.

This Recommended Form is the property of the Greater Capital Area Association of REALTORS®, Inc. and is for use by members only. Previous editions of this Form should be destroyed.

GCAAR Form #900 - REA Disclosure

Page 1 of 8

DocuSign Envelope ID: 2A3645EA-1CA4-47C1-B166-80F9A6076C2D

Exemptions:

- A. Property is NOT a "Single Family Home"
- **B.** Transfer is an intra-family transfer under MD Tax Property Code Section 13-207
- C. Sale is by a lender or an affiliate or subsidiary of a lender that acquired the home by foreclosure or deed in lieu of foreclosure
- **D.** Sale is a sheriff's sale, tax sale or sale by foreclosure, partition or by a court appointed trustee
- E. A transfer by a fiduciary in the course of the administration of a decedent's estate, guardianship, conservatorship or trust.
- F. A transfer of a home to be converted by the buyer into a use other than residential or to be demolished.
- G. Property is located in the Town of Barnesville, Town of Kensington, Town of Poolesville, or City of Rockville.

If not exempt above, a copy of the radon test result is attached **Yes NONO**. If no, Seller will provide the results of a radon test in accordance with Montgomery County Code Section 40-13C unless the Contract includes a radon contingency.

NOTE: In order to request Seller to remediate, a radon contingency must be included as part of the Contract.

5. AVAILABILITY OF WATER AND SEWER SERVICE:

- A. Existing Water and Sewer Service: Refer to the Seller's Water Bills or contact WSSC at 301-206-4001 or City of Rockville at 240-314-8420.
- B. Well and Septic Locations: Contact the Department of Permitting Services "DPS", Well and Septic, or visit <u>http://permittingservices.montgomerycountymd.gov/DPS/general/Home.aspx</u>. For well and/or septic field locations, visit <u>http://permittingservices.montgomerycountymd.gov/DPS/online/eInformationRequest.aspx</u>, or for homes built before 1978, request an "as built" drawing in person using DPS's "Septic System Location Application" form. Homes built prior to 1960 maybe filed on microfiche, and, if outside a subdivision, the name of the original owner may be required. An original owner's name can be found among the Land Records at the County Courthouse. Allow two weeks for the "as built" drawing.
- C. <u>Categories:</u> To confirm service area category, contact the Montgomery County Department of Environmental Protection ("DEP") Watershed Management Division or visit <u>waterworks@montgomerycountymd.gov</u>.

If no, has it been approved for connection to public water? Yes No Do not know If not connected, the source of potable water, if any, for the Property is:	
If not connected, the source of potable water, if any, for the Property is:	
B. Sewer: Is the Property connected to public sewer system? Yesses No	
If no, answer the following questions:	
1 Has it been approved for connection to public sewer?	
2. Has an individual sewage disposal system been constructed on Property? Yes N	lo
Has one been approved for construction? Yes No	
Has one been disapproved for construction 🛛 Yes 🗌 No 🗌 Do not know	
If no, explain:	

- D. Recommendations and Pending Amendments (if known):
 1. The applicable master plan contains the following recommendations regarding water and sewer service to the Property:
 - 2. The status of any pending water and sewer comprehensive plan amendments or service area category changes that would apply to the Property:
- E. Well and Individual Sewage System: When a Buyer of real property that is located in a subdivision on which an individual sewage disposal system has been or will be installed receives the copy of the recorded subdivision plat, the Buyer must confirm in writing by signing said Plat that the Buyer has received and reviewed the Plat, including any restrictions on the location of initial and reserve wells, individual sewage disposal systems, and the buildings to be served by any individual sewage disposal system.

©2019 The Greater Capital Area Association of REALTORS®, Inc.

This Recommended Form is the property of the Greater Capital Area Association of REALTORS®, Inc. and is for use by members only. Previous editions of this Form should be destroyed.

Page 2 of 8

Produced with zipForm® by zipLogix 18070 Fifteen Mile Road, Fraser, Michigan 48026 www.zipLogix.com

By signing below, the Buyer acknowledges that, prior to signing the Contract, the Seller has provided the information referenced above, or has informed the Buyer that the Seller does not know the information referenced above; the Buyer further understands that, to stay informed of future changes in County and municipal water and sewer plans, the Buyer should consult the County Planning Board or any appropriate municipal planning or water and sewer agency.

BuyerDateBuyerDate

- 6. <u>CITY OF TAKOMA PARK</u>: If this property is located in Takoma Park, the Takoma Park Sales Disclosure must be attached. See GCAAR Takoma Park Sales Disclosure Notice of Tree Preservation Requirements and Rental Housing Laws.
- 7. HOMEOWNER'S, CONDOMINIUM OR COOPERATIVE ASSOCIATION ASSESSMENTS: The Property is located in a Yes Homeowners Association with mandatory fees (HOA) (refer to GCAAR HOA Seller Disclosure / Resale Addendum for MD, attached), and/or Condominium Association (refer to GCAAR Condominium Seller Disclosure / Resale Addendum for MD, attached) and/or Cooperative (refer to GCAAR Co-operative Seller Disclosure / Resale Addendum for MD & DC, attached) and/or Other (ie: Homeowners Association/Civic Association WITHOUT dues):
- 8. <u>UNDERGROUND STORAGE TANK</u>: For information regarding Underground Storage Tanks and the procedures for their removal or abandonment, contact the Maryland Department of the Environment or visit <u>www.mde.state.md.us</u> **Does the Property contain an UNUSED underground storage tank?** Yes **NO**¹⁰ **Unknown.** If yes, explain when, where and how it was abandoned:

9. DEFERRED WATER AND SEWER ASSESSMENT:

A. <u>Washington Suburban Sanitary Commission (WSSC) or Local Jurisdiction</u>:

Are there any potential Front Foot Benefit Charges (FFBC) or deferred water and sewer charged for which the buyer may become liable which do not appear on the attached property tax bills? Yes Yes

If yes, **EITHER** the Buyer agrees to assume the future obligations and pay future annual assessments in the amount of , **OR** Buyer is hereby advised that a schedule of charges has not yet been established by the water and sewer authority, **OR** a local jurisdiction has adopted a plan to benefit the property in the future.

B. <u>Private Utility Company</u>:

Are there any deferred water and sewer charges paid to a Private Utility Company which do NOT appear on the attached property tax bills? **Nov** es \square No. If yes, complete the following:

EFFECTIVE OCTOBER 1, 2016: NOTICE REQUIRED BY MARYLAND LAW REGARDING DEFERRED WATER AND SEWER CHARGES

This Property is subject to a fee or assessment that purports to cover or defray the cost of installing or maintaining during construction all or part of the public water or wastewater facilities constructed by the developer. This fee or assessment is **800** payable annually in **January** (month) until **1/1/2045** (date) to (name and address) (hereafter called "lienholder"). There may be a right of prepayment or a discount for early prepayment, which may be ascertained by contacting the lienholder. This fee or assessment is a contractual obligation between the lienholder and each owner of this Property, and is not in any way a fee or assessment imposed by the county in which the Property is located.

If a Seller subject to this disclosure fails to comply with the provisions of this section:

(1) Prior to Settlement, the Buyer shall have the right to rescind the contract and to receive a full refund of all deposits paid on account of the contract, but the right of rescission shall terminate 5 days after the Seller provides the Buyer with the notice in compliance with this section

(2) Following Settlement, the Seller shall be liable to the Buyer for the full amount of any open lien or assessment.

©2019 The Greater Capital Area Association of REALTORS®, Inc.

This Recommended Form is the property of the Greater Capital Area Association of REALTORS®, Inc. and is for use by members only. Previous editions of this Form should be destroyed.

GCAAR Form #900 - REA Disclosure

Page 3 of 8

Produced with zipForm® by zipLogix 18070 Fifteen Mile Road, Fraser, Michigan 48026 www.zipLogix.com

15918 Chieftain

10. SPECIAL PROTECTION AREAS (SPA):

Refer to http://www.montgomeryplanning.org/environment/spa/faq.shtm for an explanation of the "SPA" legislation and a map detailing protected areas. To determine if a particular property (which is located close to protected areas as designated on this map) is located within the boundaries of a "SPA," contact: spa@mncppc-mc.org, or call 301-495-4540.

Is this Property located in an area designated as a Special Protection Area? Yes 🗶 No. If yes, special water quality measures and certain restrictions on land uses and impervious surfaces may apply. Under Montgomery County law, Special Protection Area (SPA) means a geographic area where:

- A. Existing water resources, or other environmental features directly relating to those water resources, are of high quality or are unusually sensitive;
- B. Proposed land uses would threaten the quality or preservation of those resources or features in the absence of special water quality protection measures which are closely coordinated with appropriate land use controls. An SPA may be designated in:
 - (1) a land use plan;
 - (2) the Comprehensive Water Supply and Sewer System Plan;
 - (3) a watershed plan; or
 - (4) a resolution adopted after at least fifteen (15) days' notice and a public hearing.

The Buyer acknowledges by signing this disclosure that the Seller has disclosed to the Buyer the information contained in Sections A and B before Buyer executed a contract for the above-referenced Property. Further information is available from the staff and website of Maryland-National Capital Area Park and Planning Commission (M-NCPPC).

Buyer	Buyer

- 11. PROPERTY TAXES: Each property in Montgomery County, MD is assessed for annual real property taxes based on several different components. A copy of the tax bill will reflect which categories and components are applicable to this Property, including, whether the Property is located in a municipality, a special taxing district, a development district, a proposed development district, and/or whether this Property is subject to a special area tax or any WSSC front foot benefit charges. Definitions and explanations of each of these categories can be obtained at the Montgomery County Department of Finance website in the "Frequently Asked Questions" section located at www.montgomerycountymd.gov/apps/tax and select "FAQ". Additional information relating to taxes and the assessment and appeal process can be located at www.dat.state.md.us/sdatweb/taxassess.html - this provides tax information from the State of Maryland.
 - A. Current Tax Bill: IN ACCORDANCE WITH MONTGOMERY COUNTY CODE SECTION 40-12C, THE SELLER(S) MUST ATTACH HERETO A COPY OF THE CURRENT REAL PROPERTY TAX BILL FOR THIS PROPERTY. A copy of the tax bill for this Property can be obtained at www.montgomerycountymd.gov/apps/tax.
 - Estimated Property Tax & Non-Tax Charges: IN ADDITION, SELLER(S) ARE REQUIRED TO PROVIDE POTENTIAL B. BUYERS WITH THE ESTIMATED PROPERTY TAX AND NON-TAX CHARGES FOR THE FIRST FULL FISCAL YEAR OF OWNERSHIP. Information relative to this estimate, including how it was calculated and its significance to Buyers can be obtained at www.montgomerycountymd.gov/estimatedtax.

Buyer acknowledges receipt of both tax disclosures.

Buyer's Initials

12. <u>DEVELOPMENT DISTRICT DISCLOSURE - NOTICE OF SPECIAL TAX OR ASSESSMENT:</u>

A Development District is a special taxing district in which owners of properties pay an additional tax or assessment in order to pay for public improvements within the District. Typically, the Development District Special Tax will increase approximately 2% each July 1. For more information, please contact the Montgomery County Department of Finance. FAQ's regarding Development Districts can be viewed at https://www2.montgomerycountymd.gov/estimatedtax/FAQ. aspx#3607. Seller shall choose one of the following:

©2019 The Greater Capital Area Association of REALTORS®, Inc.

This Recommended Form is the property of the Greater Capital Area Association of REALTORS®, Inc. and is for use by members only. Previous editions of this Form should be destroyed.

GCAAR Form #900 - REA Disclosure

Page 4 of 8

7/2019

Produced with zipForm® by zipLogix 18070 Fifteen Mile Road, Fraser, Michigan 48026 www.zipLogix.com

15918 Chieftain

The Property is located in an EXISTING Development District: Each year the Buyer of this Property must pay a special assessment or special tax imposed under Chapter 14 of the Montgomery County Code, in addition to all other taxes and assessments that are due. As of the date of execution of this disclosure, the special assessment or special tax on this Property is \$______ each year. A map reflecting Existing Development Districts can be obtained at https://www2.montgomerycountymd.gov/estimatedtax/map/Existing_DevDistricts.pdf/.

OR

The Property is located in a PROPOSED Development District: Each year the Buyer of this Property must pay a special assessment or special tax imposed under Chapter 14 of the Montgomery County Code, in addition to all other taxes and assessments that are due. The estimated maximum special assessment or special tax is <u>each year</u>. A map reflecting Proposed Development Districts can be obtained at https://www2.montgomerycountymd.gov/estimatedtax/map/dev_districts.pdf.

OR

X The Property is not located in an existing or proposed Development District.

13. TAX BENEFIT PROGRAMS:

The Property may currently be under a tax benefit program that has deferred taxes due on transfer or may require a legally binding commitment from Buyer to remain in the program, such as, but not limited to:

- A. <u>Forest Conservation and Management Program</u> (FC&MP): Buyer is hereby notified that a property under a Maryland Forest Conservation Management Agreement (FCMA) could be subject to recapture/deferred taxes upon transfer. Is the Property under FCMA? Yes No. If yes, taxes assessed shall be paid by the Buyer OR the Seller.
- B. <u>Agricultural Program</u>: Is the Property subject to agricultural transfer taxes? ☐ Yes X No. If yes, taxes assessed as a result of the transfer shall be paid by ☐ the Buyer OR ☐ the Seller. Confirm if applicable to this Property at www.dat.state.md.us/sdatweb/agtransf.html.
- C. <u>Other Tax Benefit Programs</u>: Does the Seller have reduced property taxes from any government program? Yes No. If yes, explain:

14. <u>RECORDED SUBDIVISION PLAT</u>:

Plats are available at the <u>MNCPPC</u> or at the Judicial Center, Room 218, 50 Maryland Avenue, Rockville, MD or at 240-777-9477. In order to obtain a plat you will be required to supply the Lot, Block, Section and Subdivision, as applicable, for the property. Plats are also available online at <u>http://www.montgomeryplanning.org/info/plat_maps.shtm</u> or at <u>www.plats.net</u>. Buyers shall check **ONE** of the following:

		А.	<u>Unimproved Lot and New Construction</u> : If the Property is an unimproved lot or a newly constructed house being sold for the first time, the Buyer shall be provided a copy of the recorded subdivision plat prior to entering into a contract. Buyer hereby acknowledges receipt of a copy of the recorded subdivision plat.
			OR
/ Buyer's Initials	X	B.	<u>Resale/Acknowledged Receipt</u>: If the Property is not an unimproved lot or a newly constructed house (i.e. resale), the Buyer may, in writing, waive receipt of a copy of such plat at the time of execution of the Contract, but shall, prior to or at the time of Settlement, be provided with a copy of the subdivision plat. The subdivision plat is not intended as a substitute for examination of title and does not show every restriction and easement. Buyer hereby acknowledges receipt of a copy of the recorded subdivision plat.
			OR
		C.	<u>Resale/Waived Receipt</u> : For Resale properties only, Buyer hereby waives receipt of a copy of such plat at time of execution of contract, but shall, prior to or at the time of Settlement, be provided a copy of the subdivision plat.

©2019 The Greater Capital Area Association of REALTORS®, Inc.

This Recommended Form is the property of the Greater Capital Area Association of REALTORS®, Inc. and is for use by members only. Previous editions of this Form should be destroyed.

15. AGRICULTURAL RESERVE DISCLOSURE NOTICE:

This Property is **x** is not subject to the Agricultural RESERVE Disclosure Notice requirements. These disclosures are contained in GCAAR Agricultural Zone Disclosure Notice, which must be provided to potential buyers prior to entering into a contract for the purchase and sale of a property that is subject to this Agricultural Reserve Disclosure requirement. Additional information can be obtained at http://www.mcmaps.org/notification/agricultural lands.aspx .

16. NOTICE CONCERNING CONSERVATION EASEMENTS: This Property is is not subject to a Conservation Easement. If applicable, GCAAR Conservation Easements Addendum is hereby provided. See

www.montgomervplanning.org/environment/forest/easements/easement_tool.shtm for easement locator map.

17. GROUND RENT:

This Property is is not subject to Ground Rent. See Property Subject to Ground Rent Addendum.

18. HISTORIC PRESERVATION:

Check questionable properties' status with the Montgomery County Historic Preservation Commission (301-563-3400) or go to http://www.montgomeryplanning.org/historic/index.shtm, to check applicability. Buyers of property located in the City of Rockville should be advised that structures that are 50 years old or older, or which may be otherwise significant according to criteria established by the Rockville Historic District Commission, should be notified prior to purchase that demolition and building permit applications for substantial alteration will trigger an evaluation and approval process. This process may result in the property being designated a historic site, and if so, any exterior alterations must be reviewed and approved.

- A. City of Rockville: Montgomery County Code §40-12A has been adopted by the City of Rockville.
- R. City of Gaithersburg: Montgomery County Code \$40-12A has been adopted by the City of Gaithersburg at City Code \$2-6.
- C. Other: Contact the local municipality to verify whether the Property is subject to any additional local ordinance

Has the Property been designated as an historic site in the master plan for historic preservation? Ves 🛪 No.

Is the Property located in an area designated as an historic district in that plan? Ves 🛛 No.

Is the Property listed as an historic resource on the County location atlas of historic sites? Ves **x** No.

Seller has provided the information required of Sec 40-12A as stated above, and the Buver understands that special restrictions on land uses and physical changes may apply to this Property. To confirm the applicability of this County Code (Sec 40-12A) and the restrictions on land uses and physical changes that may apply, contact the staff of the County Historic Preservation Commission, 301-563-3400. If the Property is located within a local municipality, contact the local government to verify whether the Property is subject to any additional local ordinances.

Buyer

Buyer

19. MARYLAND FOREST CONSERVATION LAWS:

- Forest Conservation Law: The Buyer is notified that the cutting, clearing, and grading of more than 5,000 square feet of forest or any A. champion tree on the Property is subject to the requirements of the Forest Conservation Law. The Buyer is required to comply with the Forest Conservation Law, Chapter 22A of the Montgomery County Code. In order to assure compliance with the law, the Buyer is notified of the need to contact the Countywide Environmental Planning Division of the Maryland-National Capital Park and Planning Commission (M-NCPPC), whether it means obtaining a written exemption from the Forest Conservation Laws from M-NCPPC or obtaining approval of a Natural Resource Inventory/Forest Stand Delineation Plan, Forest Conservation Plan, or Tree Save Plan prior to cutting, clearing, and grading of more than 5,000 square feet of forest, obtaining a grading or sediment control permit, or developing the Property. Further, Seller represents and warrants that no activities have been undertaken on the Property in violation of the Forest Conservation Law and that if such activities have occurred in violation of the applicable law, that Seller has paid all of the penalties imposed and taken all of the corrective measures requested by M-NCPPC.
- В. Forest Conservation Easements: Seller represents and warrants that the Property is **x** is not currently subject to a recorded Category I or Category II Forest Conservation Easement, Management Agreement or an approved Forest Conservation Plan, Tree Save Plan, or any other plan requiring the protection of natural areas, or any other pending obligation binding the owner of the Property under Forest Conservation Law requirements. If the Property is encumbered by any such easement or plan, attach a copy of the plat or recorded document (if available).
- 20. AIRPORTS AND HELIPORTS: The following list of airports and heliports includes those in Montgomery County and the surrounding area that may be within a five-mile radius of the Property. This list was compiled from data provided by the Washington Airports District Office of the Federal Aviation Administration and was current as of 8/1/2018. Buyer should be aware of the fact that most properties in Montgomery County are within five (5) miles of an airport or heliport installation. Refer to the FAA website for a current list: http://www.faa.gov/airports/airport_safety/airportdata_5010.

©2019 The Greater Capital Area Association of REALTORS®, Inc.

This Recommended Form is the property of the Greater Capital Area Association of REALTORS®, Inc. and is for use by members only.

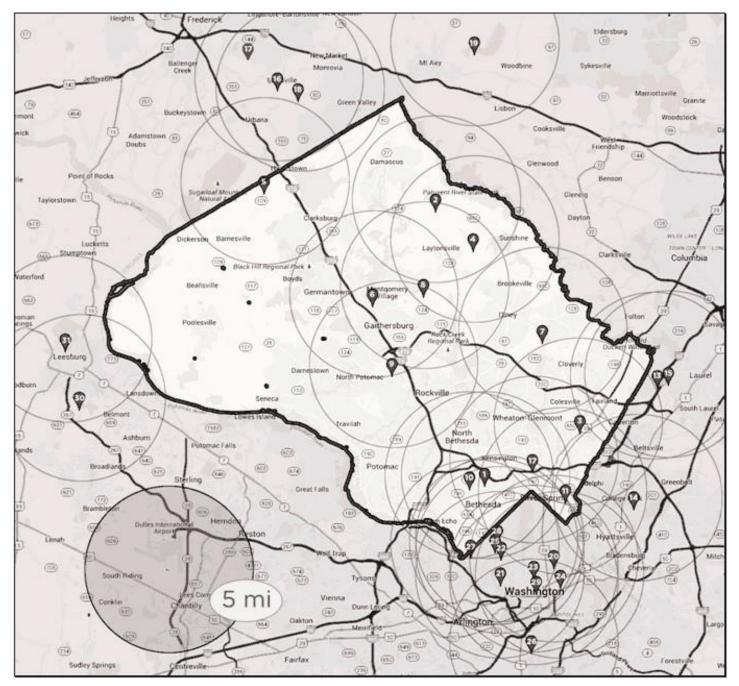
Previous editions of this Form should be destroyed.

GCAAR Form #900 - REA Disclosure

Page 6 of 8

15918 Chieftain

Produced with zipForm® by zipLogix 18070 Fifteen Mile Road, Fraser, Michigan 48026 www.zipLogix.com



MONTGOMERY COUNTY

- 1. Walter Reed National Medical Center Heliport, 8901 Rockville Pike, Bethesda, MD 20889
- 2. Davis Airport, 7200 Hawkins Creamery Road, Laytonsville, MD 20879
- Dow Jones & Company, Inc., 11501 Columbia Pike, Silver Spring, MD 20904
- Federal Support Center Heliport, 5321 Riggs Road, Gaithersburg, MD 20882
- 5. Flying M Farms, 24701 Old Hundred Road, Comus, MD 20842
- 6. IBM Corporation Heliport, 18100 Frederick Avenue, Gaithersburg, MD 20879
- 7. Maryland State Police Heliport, 7915 Montrose Road, Rockville, MD 20854
- 8. Montgomery County Airpark, 7940 Airpark Road, Gaithersburg, MD 20879
- 9. Shady Grove Adventist Hospital, 9901 Medical Center Drive, Rockville, MD 20850
- **10.** Suburban Hospital, 8600 Old Georgetown Road, Bethesda, MD 20814
- 11. Washington Adventist Hospital, 7600 Carroll Avenue, Takoma Park, MD 20912
- **12.** Holy Cross Hospital, 1500 Forest Glen Road, Silver Spring, MD, 20910
- **13.** Holy Cross Germantown, 19801 Observation Dr, Germantown, MD 20876

©2019 The Greater Capital Area Association of REALTORS®, Inc.

This Recommended Form is the property of the Greater Capital Area Association of REALTORS®, Inc. and is for use by members only. Previous editions of this Form should be destroyed.

GCAAR Form #900 - REA Disclosure

Page 7 of 8

PRINCE GEORGE'S COUNTY

- 14. Citizens Bank Helipad, 14401 Sweitzer Lane, Laurel, MD 20707
- 15. College Park, 1909 Cpl Frank Scott Drive, College Park, MD 20740
- The Greater Laurel Beltsville Hospital, 7100 Contee Road, Laurel, 16. MD 20707

FREDERICK COUNTY

- 17. Faux-Burhams Airport, 9401 Ball Road, Ijamsville, MD 21754
- 18. Ijamsville Airport, 9701C. Reichs Ford Road, Ijamsville, MD 21754
- 19. Stol-Crest Airfield, 3851 Price's Distillery Road, Urbana, MD 21754

CARROLL COUNTY

20. Walters Airport, 7017 Watersville Road, Mt. Airy, MD 21771

DISTRICT OF COLUMBIA

- 21. Bolling Air Force Base, 238 Brookley Avenue, SW, 20032
- 22. Children's National Medical Center, 111 Michigan Avenue, NW, 20010
- Washington Hospital Center, 110 Irving Street, NW, 20010 23.
- Georgetown University Hospital, 3800 Reservoir Road, NW, 20007 24.

- 25. Metropolitan Police, Dist.2, 3320 Idaho Avenue, NW, 20007
- Metropolitan Police, Dist.3, 1620 V Street, NW, 20007 26.
- 27. Metropolitan Police, Dist.5, 1805 Bladensburg Road, NE, 20002
- National Presbyterian Church, 4101 Nebraska Avenue, NW, 28. 20016
- Sibley Memorial Hospital, 5255 Loughboro Road, NW, 20016 29.
- 30. Police Harbor Patrol Branch, Water St, SW, 20024
- Steuart Office Pad, Steuart Petroleum Co., 4640 40th Street, NW, 31. 20016
- 32. Former Washington Post Building, 1150 15th Street, NW, 20017

VIRGINIA

- 33. Ronald Reagan Washington National Airport, Arlington County 20001
- 34. Leesburg Executive, 1001 Sycolin Road, Leesburg, 22075
- 35. Loudoun Hospital Center, 224 Cornwall, NW, Leesburg, 22075
- 36. Dulles International Airport, 1 Saarinen Cir, Dulles, VA 20166
- 21. ENERGY EFFICIENCY DISCLOSURE NOTICE: Before signing a contract for the sale of a single-family home (single-family attached, including condominiums or detached residential building), Sellers of Montgomery County properties must provide Buyers with the following:
 - A. Information Disclosure: Information about home energy efficiency improvements, including the benefit of conducting a home energy audit. Buyers should visit the following websites for this information: http://www.montgomerycountymd.gov/green/Resources/Files/energy/Home-Sales-Disclosure.pdf
 - <u>Usage History</u>: Has the home been owner-occupied for the immediate prior 12 months? X Yes No If property has been owner-B. occupied for any part of the past 12 months, Seller must provide copies of electric, gas and home heating oil bills OR cost and usage history for the single-family home for that time. Sellers may use GCAAR Utility Cost and Usage History Form to disclose the utility costs and usage history.

By signing below, Seller acknowledges he has carefully examined this form, and that the information is complete, accurate, and current to the best of his knowledge at the time of entering into a contract. Buyer agrees he has read this Addendum carefully and understands the information that has been disclosed.

DocuSigned by:			
Jerry Gotzon	2/24/2021		
Seller BFEFFFD11CD54C8	Date	Buyer	Date
Terry A Gotzon			
DocuSigned by:	2/24/2021		
Seller 6184C5BF2EE4B4 Peng Gotzon	Date	Buyer	Date

©2019 The Greater Capital Area Association of REALTORS®, Inc.

This Recommended Form is the property of the Greater Capital Area Association of REALTORS®, Inc. and is for use by members only.

Previous editions of this Form should be destroyed.

Page 8 of 8

Address





Utility Cost and Usage History Form

For use in Montgomery County, Maryland 15918 Chieftain Ave, Rockville, MD 20855-2134

Month Year Electric Gas **Heating Oil** Total Cost: Total Usage: See Attached Total Cost: Total Usage: DocuSigned by 2/24/2021 Jerry Sot

Seller/Owner-Undigate if cole owner) Terry A Gotzon

2/24/2021

Date

Date

Seller/Owner66BadisezeEidssole owner) Peng Gotzon

©2011, The Greater Capital Area Association of REALTORS®, Inc.

This recommended form is the property of the Greater Capital Area Association of REALTORS ®, Inc. and is for use by members only. Previous editions of this form should be destroyed.

GCAAR Form # 932 -Utility Bills

Page 1 of 1

3/2011

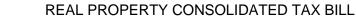
RE/MAX, 3300 Olney-Sandy Spring Rd Olney MD 20832 Phone: (301)785-9075 Fax: 3017748302 15918 Chieftain Robert Kerxton Produced with zipForm® by zipLogix 18070 Fifteen Mile Road, Fraser, Michigan 48026 www.zipLogix.com

15918 Chieftain Ave Utility Info

Month	Eletric Used/kWh	Electric Monthly Cost	Gas Used/Therms	Gas Monthly Cost
Feb-20	584	\$88.44	95.7	\$213.60
Mar-20	459	\$73.21	90.5	\$99.55
Apr-20	478	\$75.92	58.9	-\$25.67
May-20	445	\$71.46	47.5	\$38.70
Jun-20	637	\$121.94	31.8	\$49.10
Jul-20	849	\$139.39	22.6	\$38.16
Aug-20	1550	\$240.33	22.7	\$38.28
Sep-20	1009	\$154.91	21.6	\$35.76
Oct-20	713	\$108.81	19.5	\$69.46
Nov-20	500	\$71.56	18.5	\$32.06
Dec-20	485	\$70.00	50.6	\$61.18
Jan-21	750	\$105.33	92.6	\$104.86
Feb-21	534	\$78.27	99.1	\$111.91

Buyers Initials

DocuSign Envelope ID: 2A3645EA-1CA4-47C1-B166-80F9A6076C2D





ANNUAL BILL TAX PERIOD 07/01/2020-06/30/2021 FULL LEVY YEAR LEVY YEAR 2020

Department of Finance Division of Treasury 255 Rockville Pike, L-15 (Monroe Street Entrance) Rockville, MD 20850

Hours: 8:00 a.m. - 4:30 p.m. Mon. - Fri.

GOTZON TERRY A GOTZON PENG 15918 CHIEFTAIN AVE ROCKVILLE, MD 20855

PRINCIPAL RESIDENCE

ROCKVILLE	, MD 20855	Buyers Initia	ls		BILL D	ATE
					02/15/2	2021
					PROPERTY DI	ESCRIPTION
					RESIDENCES AT SHADY	,
LOT	BLOCK	DISTRICT	SUB	TAX CLASS	BILL #	ACCOUNT #
2		04	327	R053	40330528	03721047
MORTGAGE INF	ORMATION		PROPERTY ADDRESS		REFUSE AREA	REFUSE UNITS
WELLS FARGO REAL EST	ATE TAX SERVICE	1	5918 CHIEFTAIN AVE	-	R17	1
TAX DESCRIPTION		ASSESSMENT	RATE	TAX/CHARGE	*PER \$100 OF A	SSESSMENT
STATE PROPERTY TAX		626,500	.1120		CURRENT YEAR F	ULL CASH VALUE
COUNTY PROPERTY TA	X	626,500	.9912		TAXABLE AS	
SOLID WASTE CHARGE			222.8600			
WATER QUALITY PROT	ECT CHG (SF			53.80 7,188.20	626	,500
TOTAL CREDIT DESCRIPTION		ASSESSMENT	RATE			
COUNTY PROPERTY TA	X CREDIT	, loolooment	I O U E	-692.00		
TOTAL CREDITS				-692.00	CONSTANT YIELD R	ATE INFORMATION
					COUNTY RATE OF 0.6	948 IS LESS THAN
PRIOR PAYMENTS ****				6496.20	THE CONSTANT YIELD	0 RATE OF 0.7080
INTEREST				0	BY 0.0132	
	Total Annu	al Amount Due :		0.00		
YOU CAN VIEW A	ND PAY YOUR BI	LL ON THE INT	ERNET AT www.	montaomerva	ountvmd.gov/fina	nce
				· ····································	· · · · · · · · · · · · · · · · · · ·	
PLEASE RETAIN THE TOP F	PORTION FOR YOUR REC	ORDS.				
AGOMERY COL		RETURN T	HIS PORTION WITH PAYI	MENT	١	DU 1. #
		REAL PROPER	TY CONSOLIDATE	D TAX BILL	-	BILL #
\•\17 ¹ 1 ,		TAX PERIC	D 07/01/2020 - 06/3	0/2021	l	40330528
MARYLAND			FULL LEVY YEAR			
						ck Payable to:
Check here if your address ch	nanged				Montgom	ery County, MD

Check here if your address changed & enter change on reverse side.

ACCOUNT #	LEVY YEAR	AMOUNT DUE
03721047	2020	0.00

AMOUNT PAID

_ _ _ .

DUE FEB 28 2021 PLEASE INDICATE AMOUNT BEING PAID

GOTZON TERRY A GOTZON PENG **15918 CHIEFTAIN AVE** ROCKVILLE, MD 20855

208202064033052870000000000000000000000

Printed on: 2/23/2021 9:55:36 PM



Real Property Estimated Tax and Other Non-tax Charges a new owner will pay in the first full fiscal year of ownership

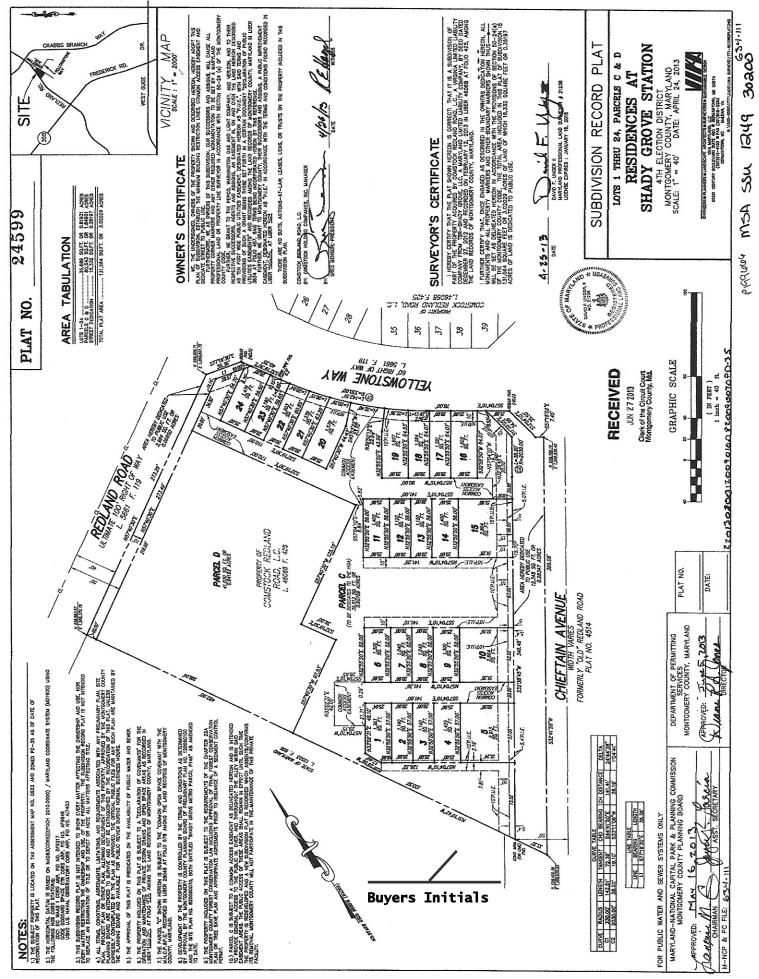
Buyers Initials

ACCOUNT NUM	BER:	03721047
PROPERTY: OWNER NAME		GOTZON TERRY A
	ADDRESS	15918 CHIEFTAIN AVE ROCKVILLE , MD 20855-
	TAX CLASS	53
	REFUSE INFO	Refuse Area: R Refuse Unit:

TAX INFORMATION:

TAX DESCRIPTION	FY21 PHASE-IN VALUE ₁	FY20 RATE ₂	ESTIMATED FY21 TAX/CHARGE
STATE PROPERTY TAX	604,500	.1120	\$677.04
COUNTY PROPERTY TAX ₃	604 , 500	.9912	\$5,991.8
SOLID WASTE CHARGE ₄		222.8600	\$222.86
WATER QUALITY PROTECT CHG (SF ₄			\$53.8
ESTIMATED TOTAL ₆			\$6,945.5

DocuSign Envelope ID: 2A3645EA-1CA4-47C1-B166-80F9A6076C2D



MONTGOMERY COUNTY CIRCUIT COURT (Subdivision Plats, MO) Plat Based MSA 4549 S0200, Bate eventee Meinel Bale Bols Sols (Sate eventee) (Sate and Sate and Sate

UTILITY FUNDING B C/O BILLING & MANAGEMENT SERVICES, LLC 3420 MORNINGWOOD DRIVE OLNEY, MD 20832



RETURN SERVICE REQUESTED

INVOICE UTILITY FUNDING 11 Deferred Water & Sewer Assessment

> From: UTILITY FUNDING II Account# 001153291801 Date: 11/16/20 Total Due: \$800.00

For questions on your account please call 301-924-5600.

TERRY & PENG GOTZON

15918 CHIEFTAIN AVENUE ROCKVILLE MD 20855

Billing and Management Services, LLC has been retained by your Private Utility Company to collect your Annual Deferred Water & Sewer Facilities Charge. This charge is outlined in the Declaration of Water and Sewer Charges and recorded in the county land records where your home is located. This charge is unrelated to your water and sewer usage bill. It is imposed by the developer of a community to recover all or a portion of the costs of installing the water and sewer infrastructure.

MAKING YOUR PAYMENT:

Please include the tear-off portion below and mail your check made payable to your utility company to the P.O. Box address. If you are utilizing your bank's bill-pay service, please send your payment to our corporate office address at 3420 Morningwood Drive, Olney, Maryland 20832.

Please note that delinquent accounts are subject to late fees, attorney fees, interest, and collection costs as outlined in the Declaration. Any owner may prepay at any time without penalty the full term of the water and sewer charge.

For further information regarding this annual assessment, and additional payment options, please visit our website at www.billingandmanagementservices.com or call our office at 301-924-5600.

The remaining balance is (\$19,730.41), due at (\$800.00) annually, for the remaining (24) years plus the final years prorated amount of (\$530.41) and any amount currently outstanding on the account.

RETAIN THIS PORTION FOR YOUR RECORDS. CHECK NO. ____ DATE PAID AMOUNT PAID

DETACH BELOW COUPON, AND RETURN IT WITH YOUR PAYMENT

Account Number	Date Due	Amount
001153291801	Jan 1, 2021	\$800.00
Make check payable to:	If RECEIVED After	Pay This Amount
UTILITY FUNDING II	Jan 15, 2021	\$880.00

TERRY & PENG GOTZON

15918 CHIEFTAIN AVENUE ROCKVILLE MD 20855

UTILITY FUNDING II C/O BILLING & MGMT SERVICES, LLC PO BOX 96711 WASHINGTON, DC 20090-6711

001123541901111650500000090000 1